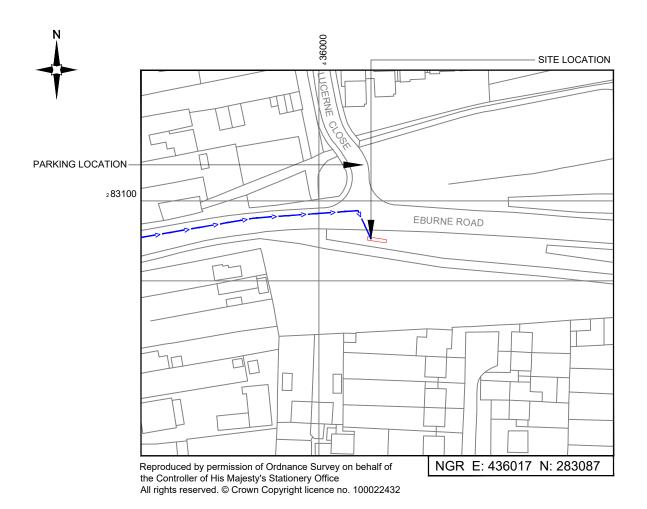
Reproduced by permission of Ordnance Survey on behalf of the Controller of Her Majesty's Stationery Office All rights reserved. © Crown Copyright licence no. 100022432

SITE AREA PLAN

0 1:50,000 1km 2



SITE PHOTOGRAPH





GOOGLE MAPS QR CODE

GOOGLE MAPS - https://goo.gl/maps/Ehqjz9tjRsnAWk1i9 STREETVIEW - https://goo.gl/maps/EgsoATMAS8GoeXSw6 NOTES:

1. ALL DIMENSIONS IN MM UNLESS OTHERWISE NOTED.

Access Route To Site

Directions To Site: - Follow M6 to Exhall. Take exit 3 from M6 6 min (6.2 mi). Head east on M6 5.8 mi. At junction 3, take the A444 exit to Coventry (N)/Nuneaton/Bedworth/B4113 0.4 mi. Continue on B4113. Drive to Eburne Rd in Coventry 7 min (2.5 mi). At Exhall Interchange, take the 3rd exit onto Pickards Wy/B4113 0.6 mi. At the roundabout, take the 3rd exit onto Longford Rd/B4113. Continue to follow B4113 0.7 mi. Turn left onto Oakmoor Rd 0.2 mi. Continue onto Grange Rd 0.1 mi. At the roundabout, take the 2nd exit onto Jacker's Rd 0.3 mi. Turn right onto Aldermans Green Rd/B4109 0.3 mi. Turn left onto Eburne Rd. Destination will be on the right 308 ft.

)	Detailing for Landscaping Amend	RF	GBC	15.08.23
	Proposed Landscaping Amend	RF	GBC	14.07.23
3	Site Location Amended	JS	GBC	26.04.23
4	Issued for Planning	JWO	RWB	06.04.23
ΞV	MODIFICATION	BY	СН	DATE

CK Hutchison Networks (UK) Limited

Green Park, 450 Longwater Avenue, Reading, RG30 3UR

Design Consultant & Principal Contractor:



Great British Communication: Lapwing House, Block 3 Forward Point, Tan House Lane, Widnes, Cheshire, WA8 OSL t. 44 (0)151 420 4128

Site Name:

EBURNE ROAD

3UK Nominal ID:

COV21659

Address:

ALDERMAN'S GREEN COVENTRY WEST MIDLANDS CV2 1SE

002 SITE LOCATION PLAN

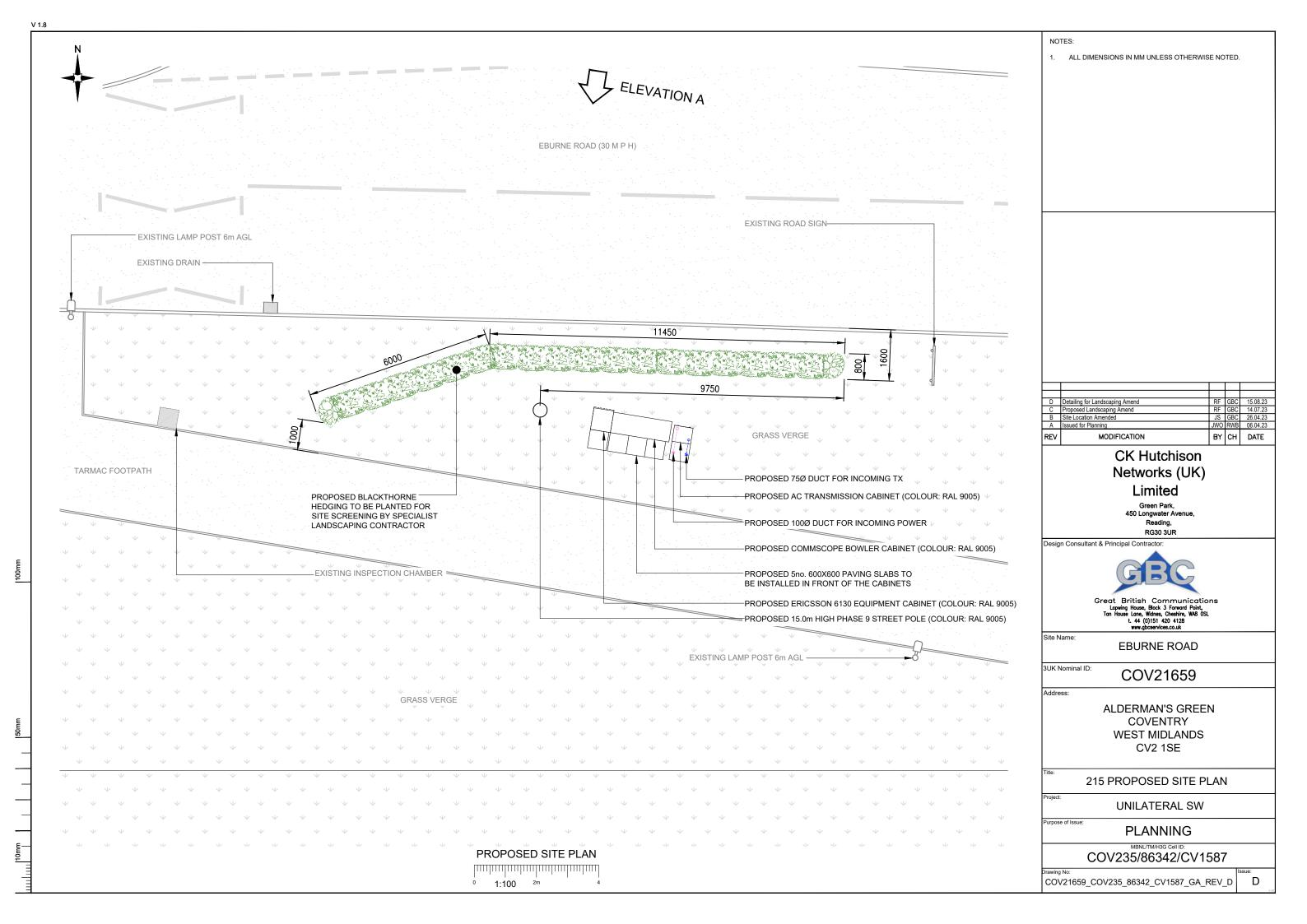
UNILATERAL SW

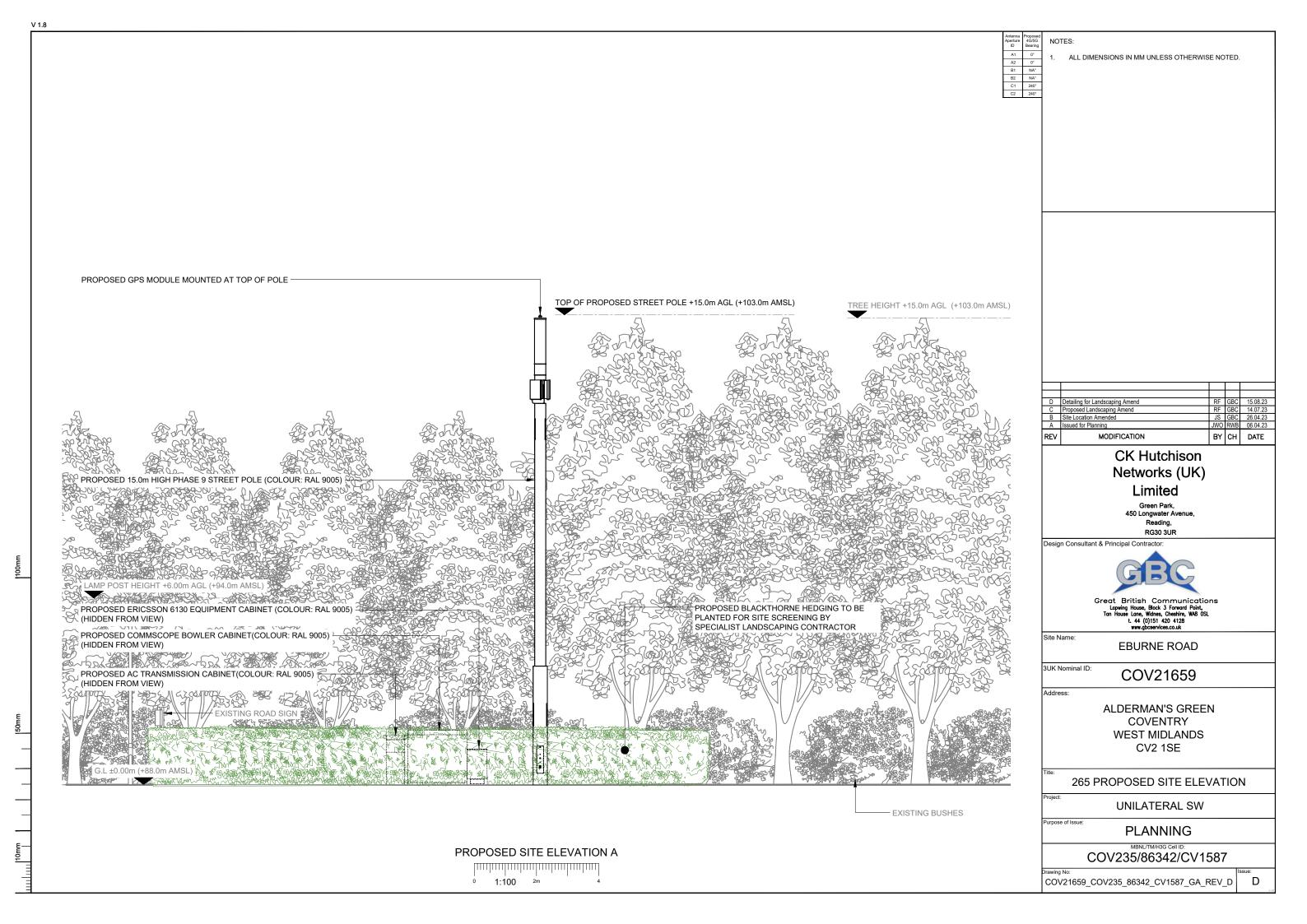
Purpose of Is

PLANNING

COV21659_COV235_86342_CV1587_GA_REV_D

MBNL/TM/H3G Cell ID: COV235/86342/CV1587





Declaration of Conformity with International Commission on Nonlonizing Radiation Protection Public Exposure Guidelines

Three UK Limited 450 Longwater Avenue Green Park Reading RG30 3UR

Declares that the proposed equipment and installation as detailed in the attached planning / General Permitted Development Order application at:

ALDERMAN'S GREEN COVENTRY WEST MIDLANDS CV2 1SE

is designed to be in full compliance with the requirements of the radio frequency public exposure guidelines of the International Commission on Non-Ionizing Radiation Protection¹ as expressed in EU Council Recommendation 1999/519/EC of 12 July 1999 "on the limitation of exposure of the general public to electromagnetic fields (0 Hz to 300 GHz)".

Date: 26.04.23

Name: Joshua Sumner

Position: Design

Great British Communications Ltd Lapwing House Block 3Forward Point Tan House Lane Widnes Cheshire WA8 0SL

¹ The updated ICNIRP Guidelines published in March 2020 are covered by this declaration